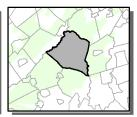




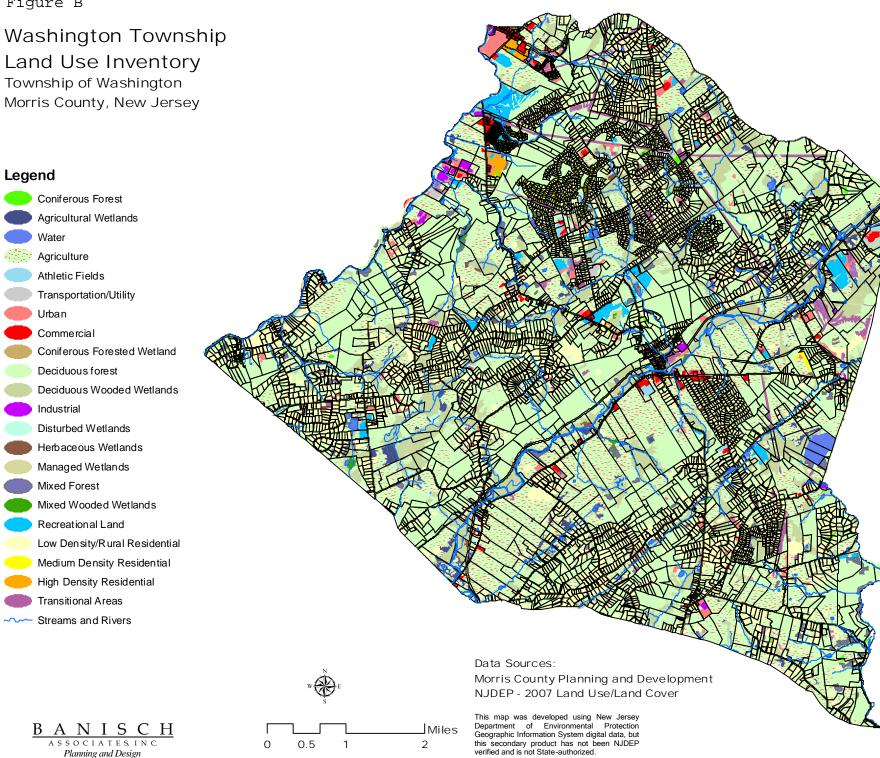
Lake Community

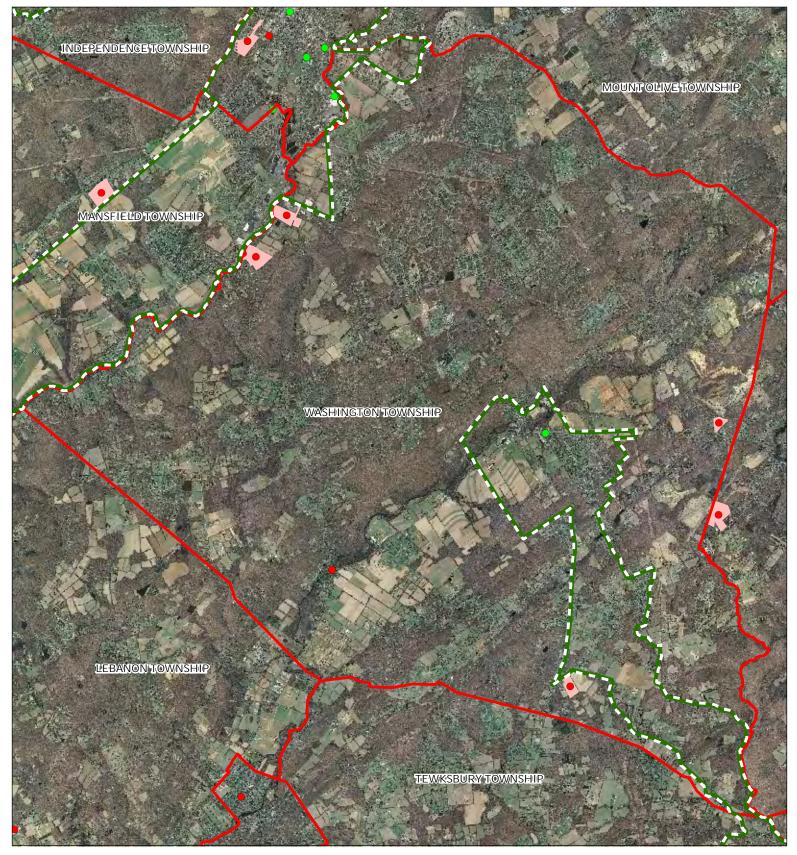
Wildlife Management



1 inch = 1.092 miles







Highlands Contaminated Site Inventory

• Tier 1 Sites

Tier 1 Sites (Polygons)

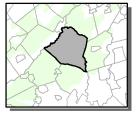
• Tier 2 Sites

Preservation Area

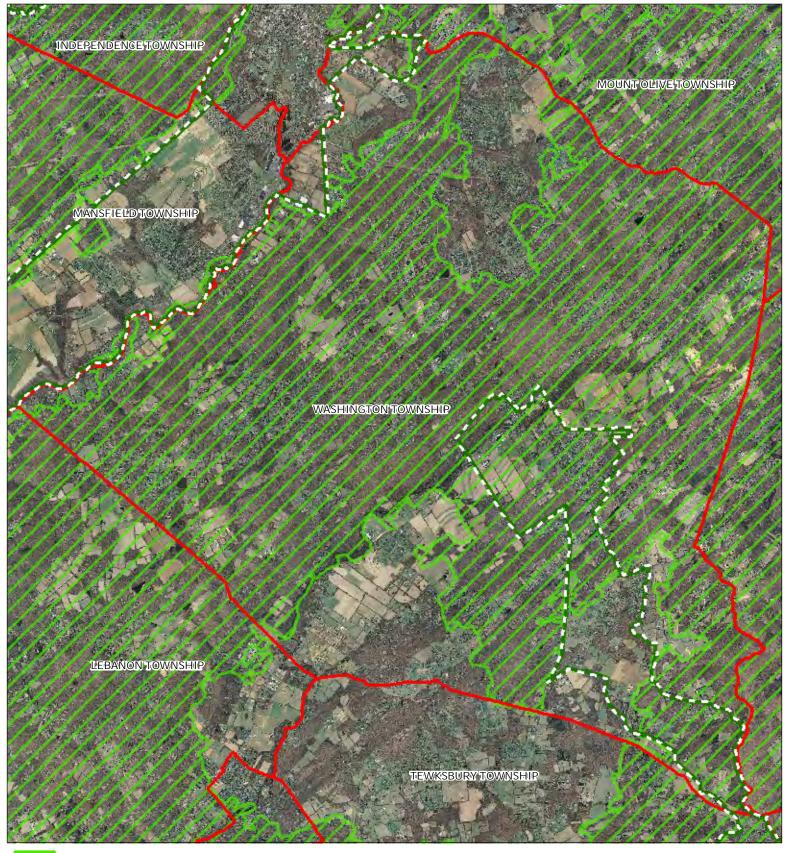
Municipal Boundaries

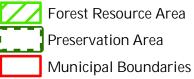
WASHINGTON TOWNSHIP Figure C





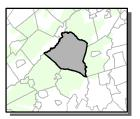




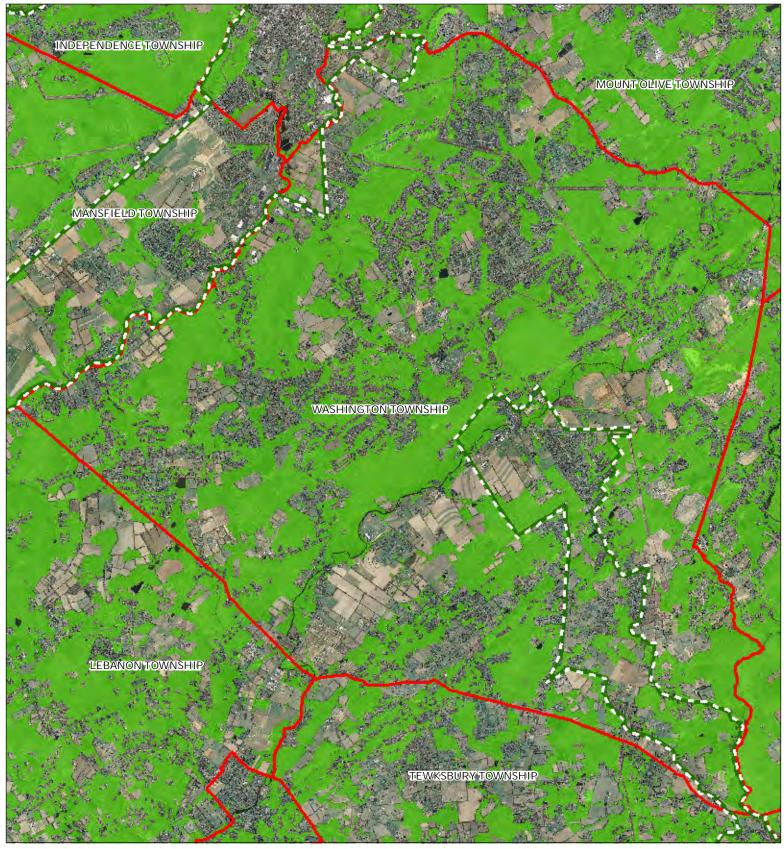


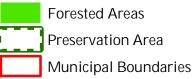
WASHINGTON TOWNSHIP Figure E





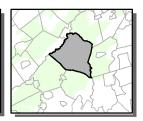






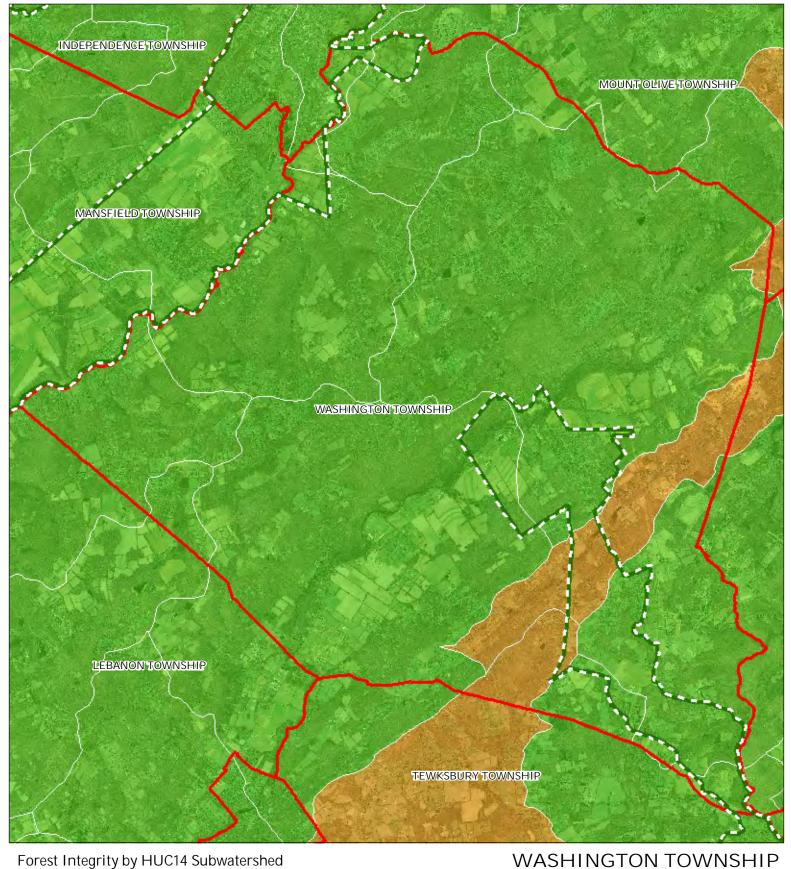
WASHINGTON TOWNSHIP Figure F









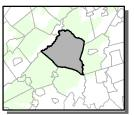




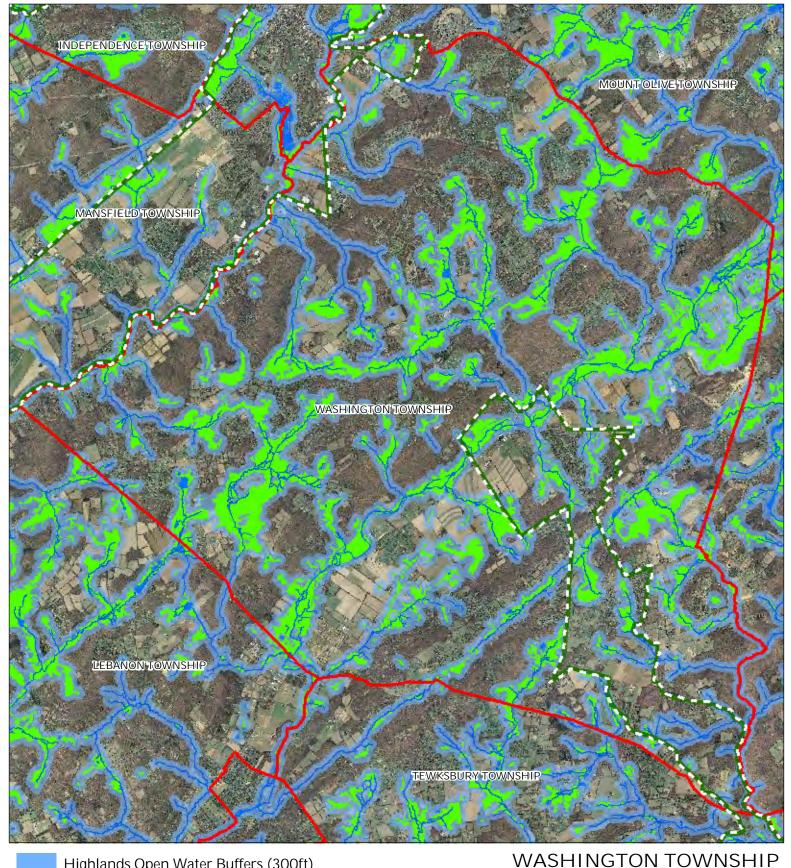
WASHINGTON TOWNSHIP

Figure G









Highlands Open Water Buffers (300ft)

Streams

Wetlands

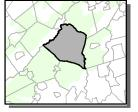
Lakes & Ponds

Preservation Area

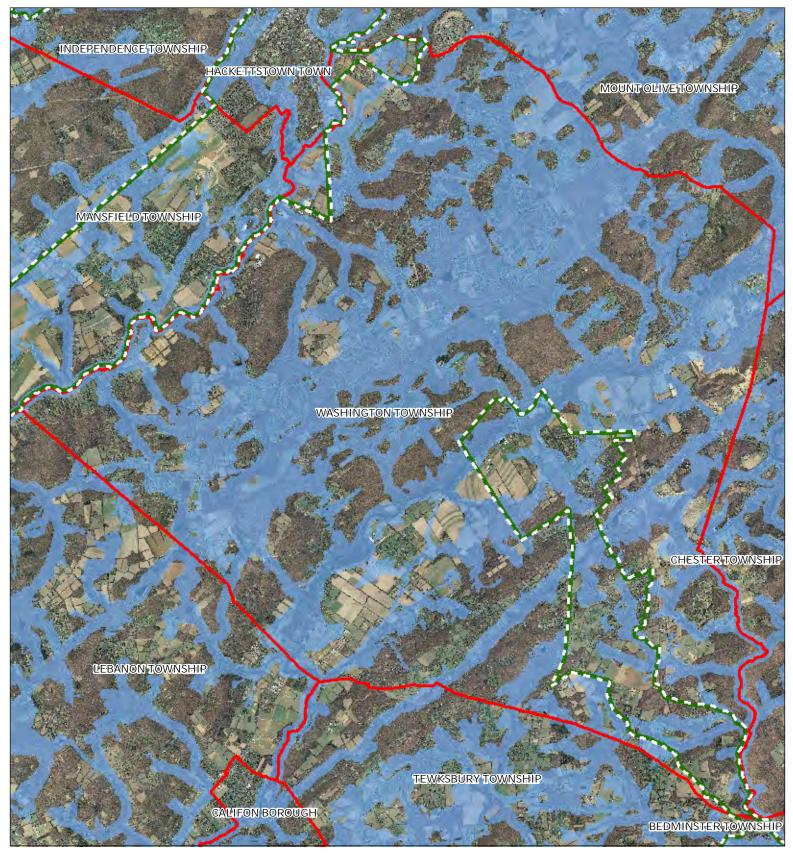
Municipal Boundaries

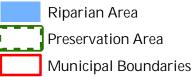
Figure H





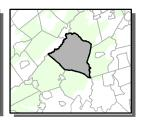




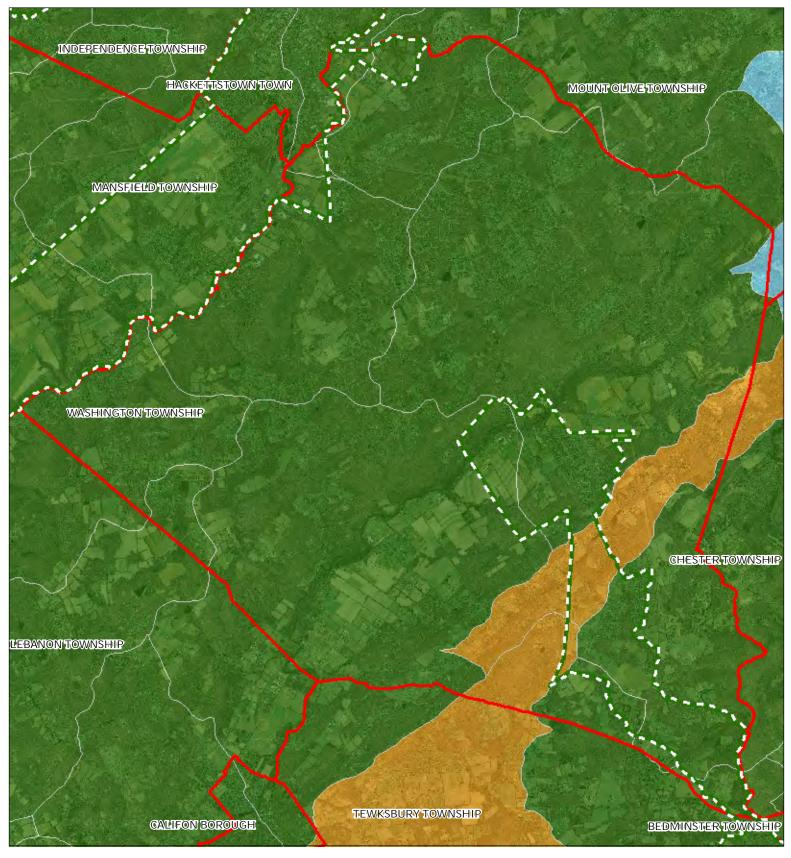


WASHINGTON TOWNSHIP Figure I







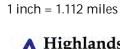


Watershed Values by HUC14 Subwatershed

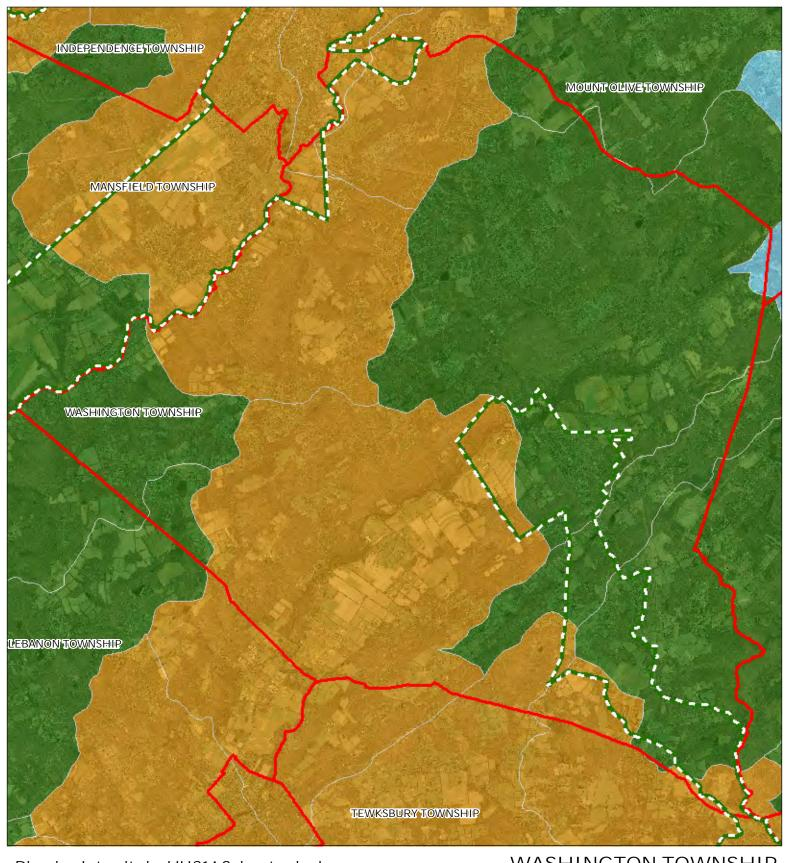


WASHINGTON TOWNSHIP Figure J







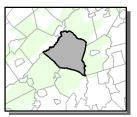


Riparian Integrity by HUC14 Subwatershed

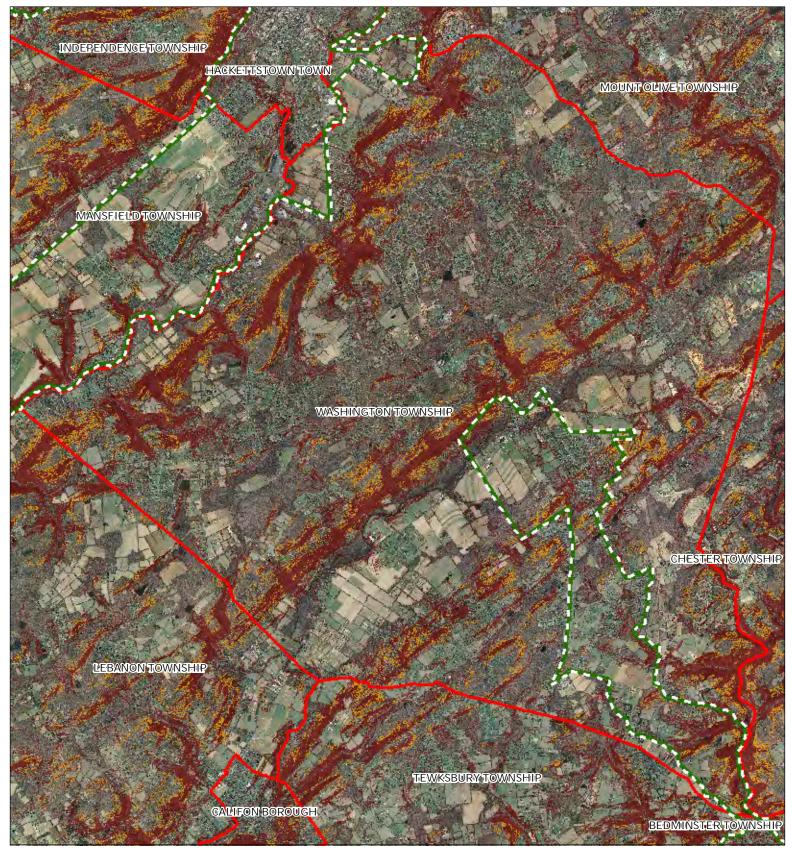


WASHINGTON TOWNSHIP Figure K









Steep Slopes

Moderate

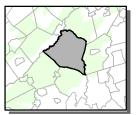
Severe

Preservation Area

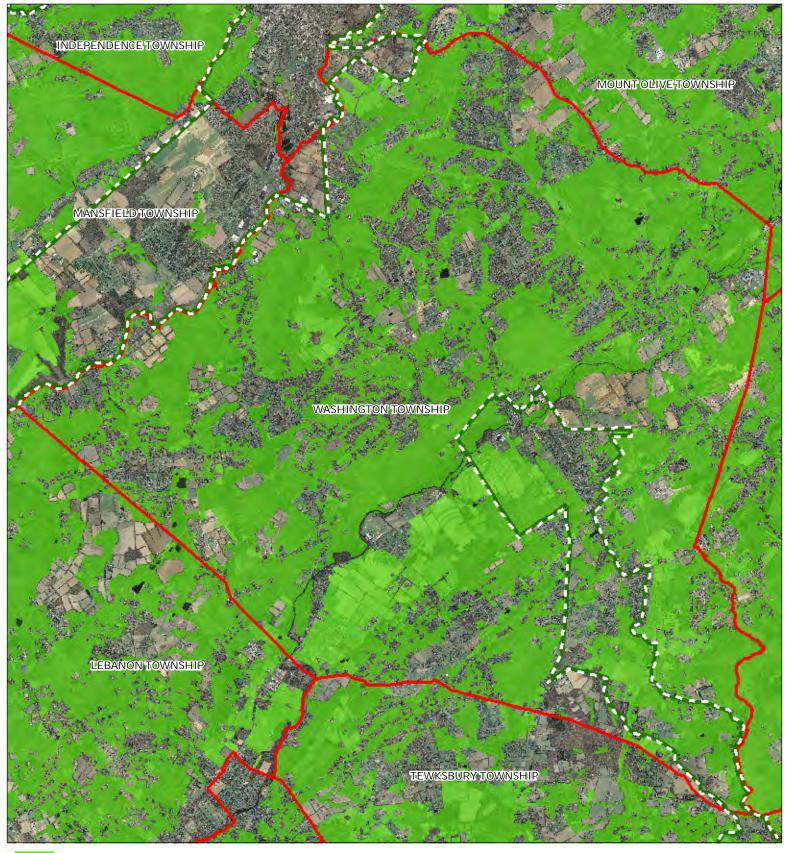
Municipal Boundaries

WASHINGTON TOWNSHIP Figure L





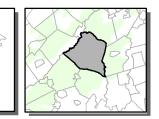




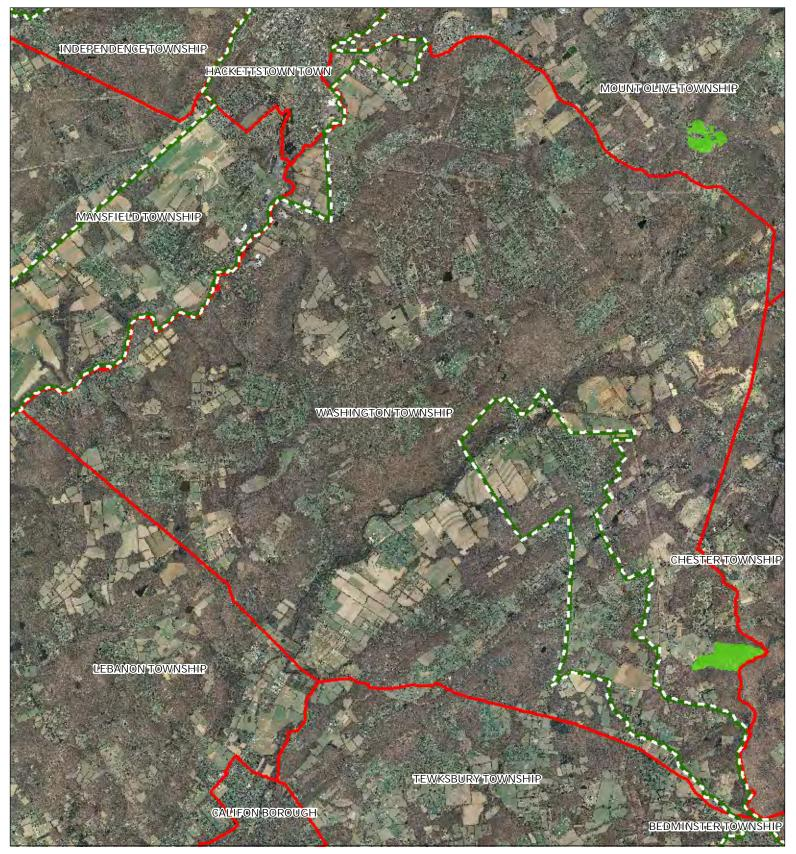


 $\begin{array}{c} \mathsf{WASHINGTON} \; \mathsf{TOWNSHIP} \\ \mathsf{Figure} \; \; \mathsf{M} \end{array}$





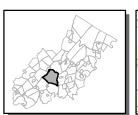





Significant Natural Areas
Preservation Area
Municipal Boundaries

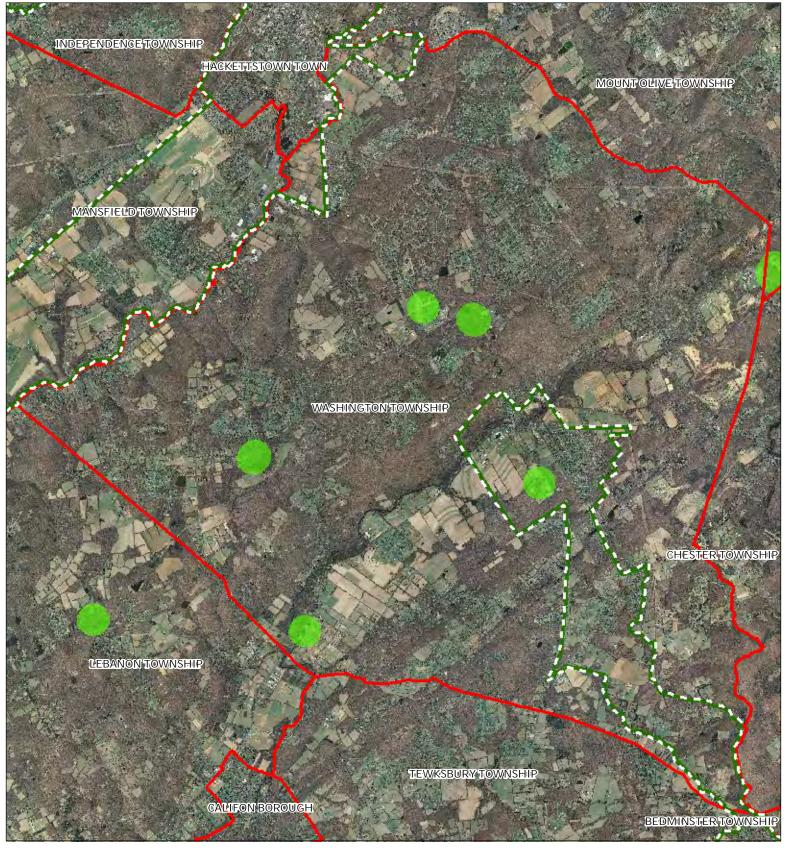
WASHINGTON TOWNSHIP

Figure N







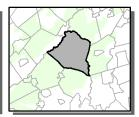


Vernal Pools + 1000ft Buffer
Preservation Area
Municipal Boundaries

WASHINGTON TOWNSHIP

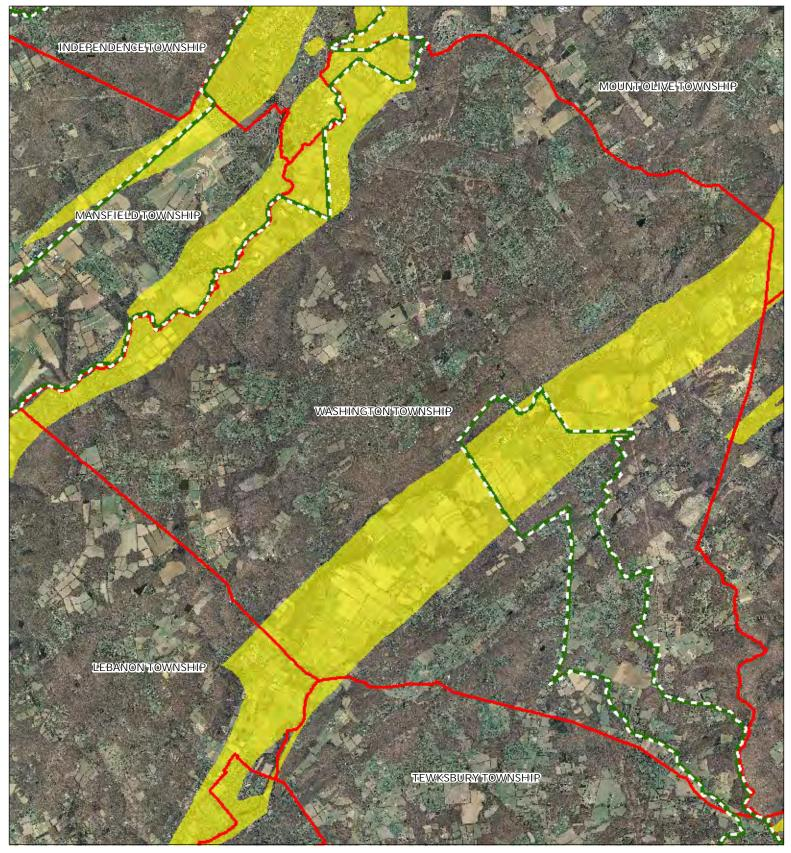
Figure O

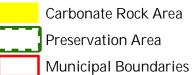






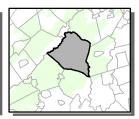




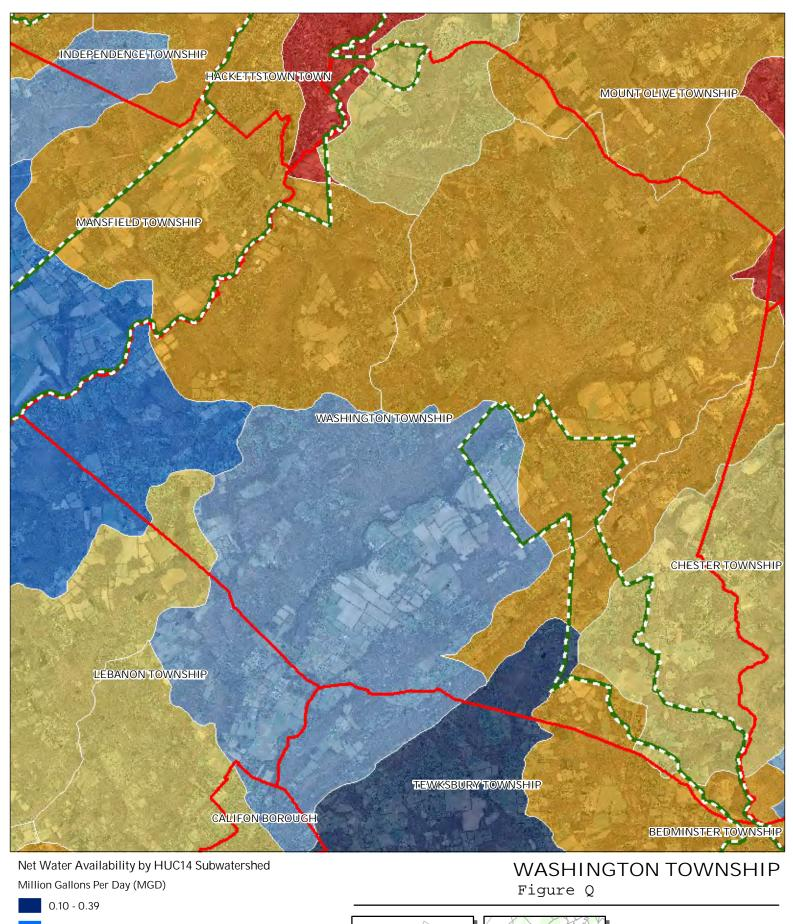


WASHINGTON TOWNSHIP Figure P









0.05 - 0.09 0.00 - 0.04 -0.09 - 0.01

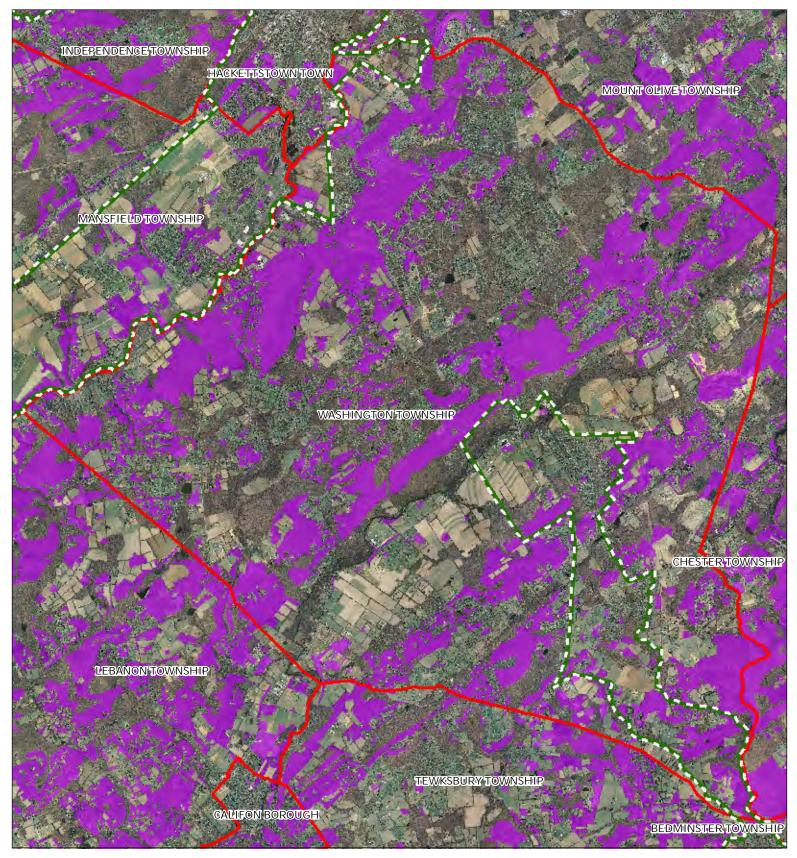
-0.99 - -0.10

-7.10 - -1.00

Preservation Area Municipal Boundaries








Prime Ground Water Recharge Areas

Preservation Area

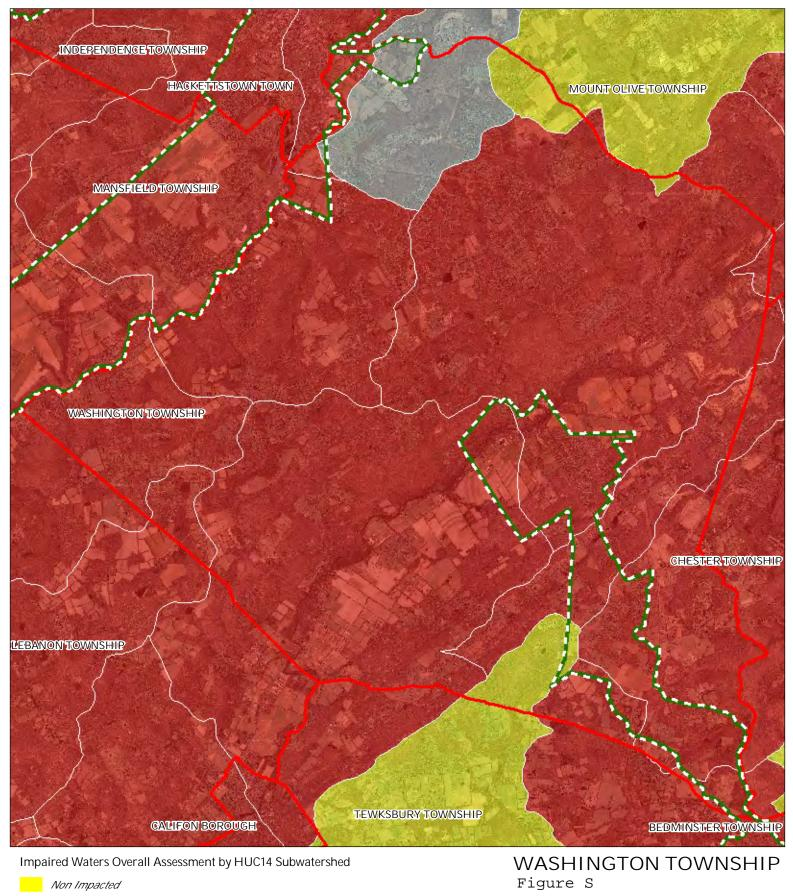
Municipal Boundaries

WASHINGTON TOWNSHIP Figure R





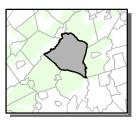




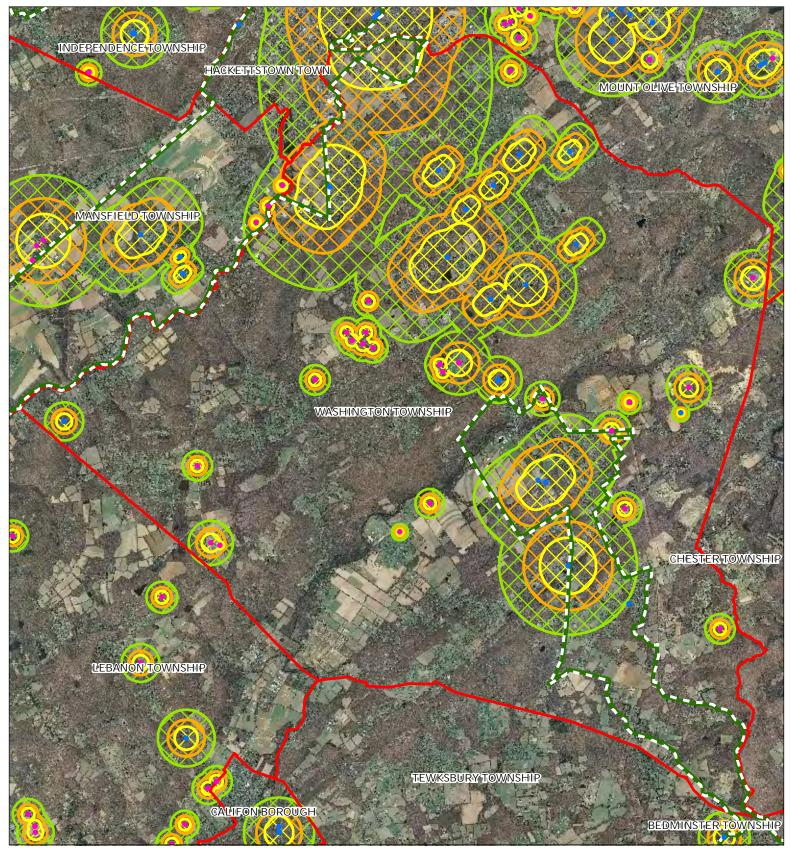
Non Impacted
Insufficient Data Available
Moderate
Water Quality Impaired
Preservation Area

Municipal Boundaries









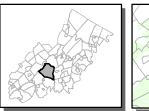
- Public Community Wells
- Non-Public Community Wells

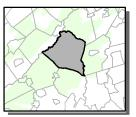
Wellhead Protection Areas



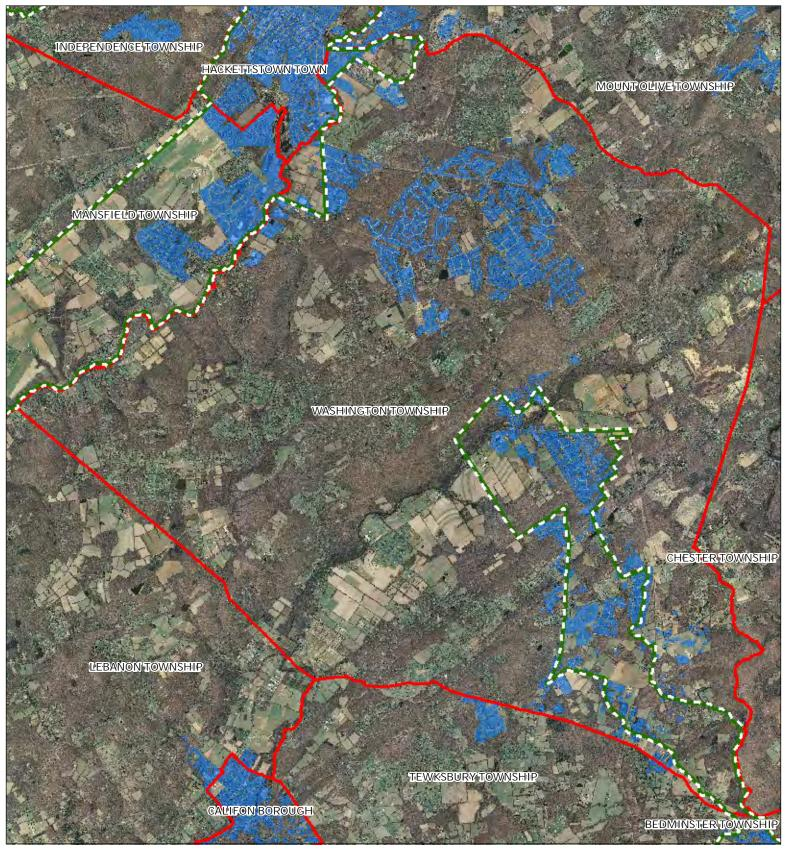


WASHINGTON TOWNSHIP Figure T










Public Community Water Systems

Preservation Area

Municipal Boundaries

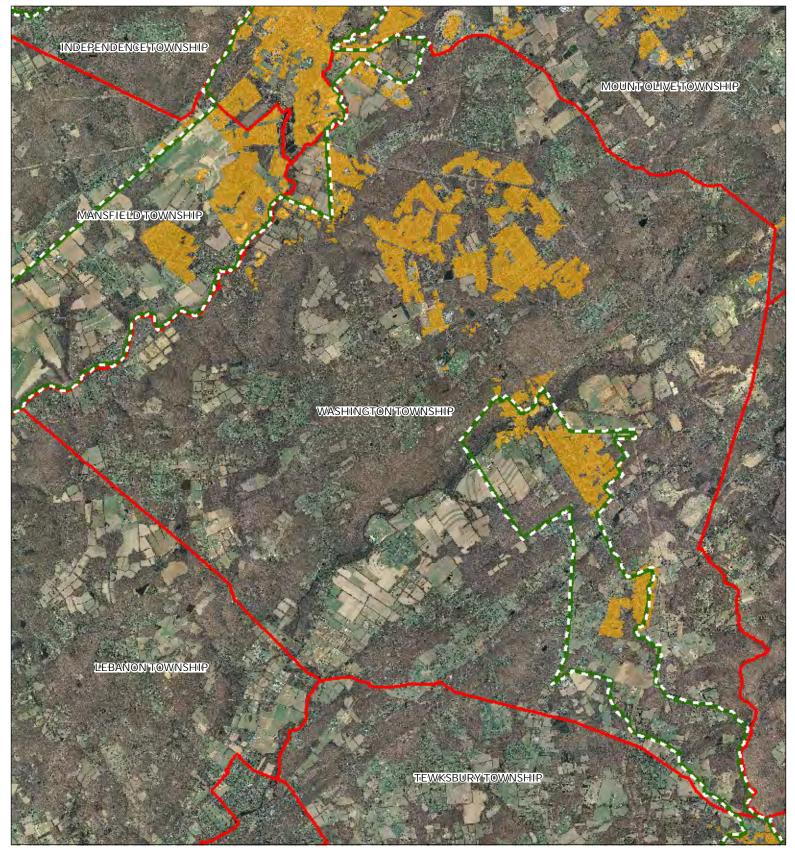
WASHINGTON TOWNSHIP Figure U











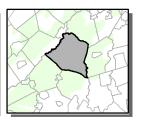
Highlands Domestic Sewerage Facilities

Existing Area Served Preservation Area Municipal Boundaries

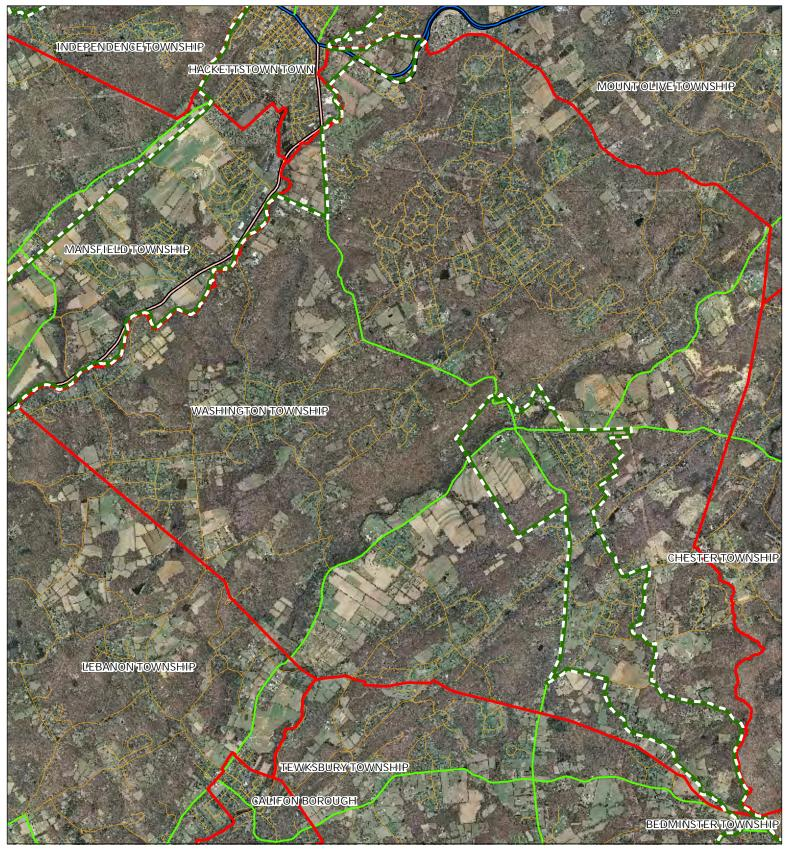
WASHINGTON TOWNSHIP











Roadway Network

Interstate Highways

U.S. Routes

State Routes

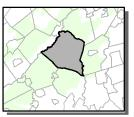
County Routes
Local Routes

Preservation Area

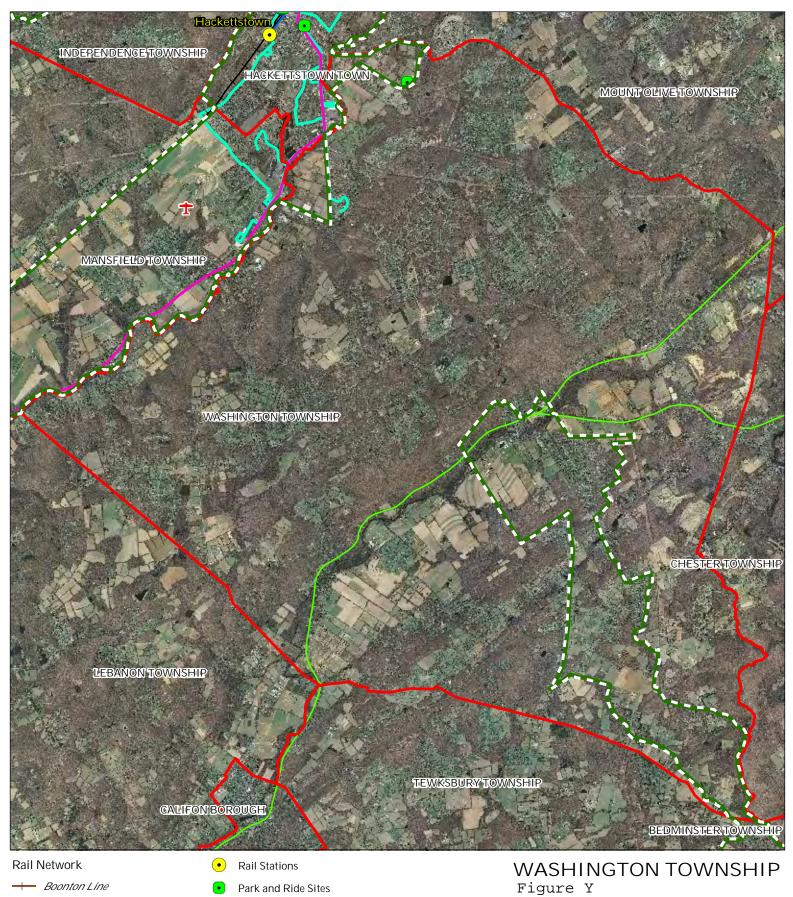
Municipal Boundaries

WASHINGTON TOWNSHIP Figure X











Freight Rail Lines

Abandoned Freight Rail

Morris and Essex Line

Main Line & Bergen County Line -

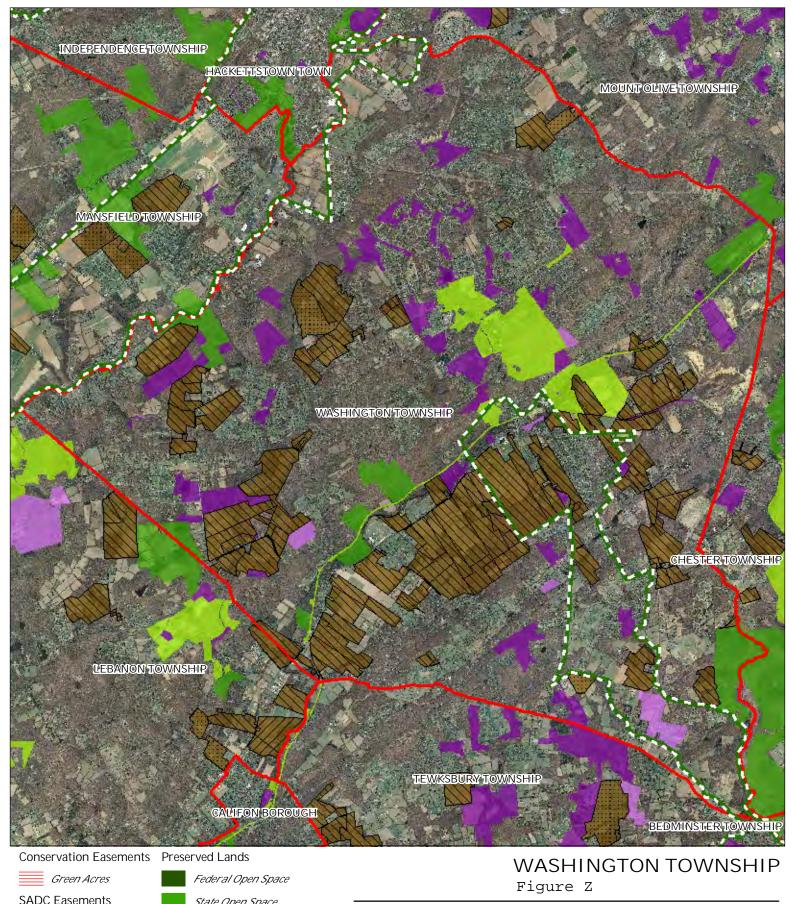
Private Bus Lines

NJ Transit Bus Lines

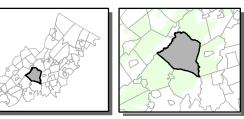






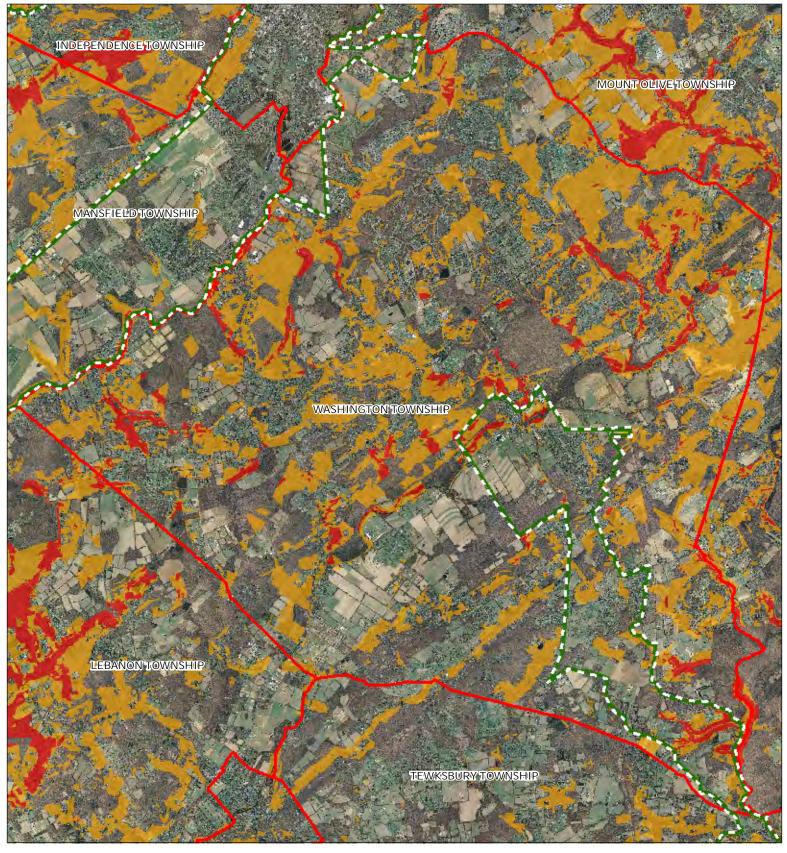












Conservation Prioirity Area

Moderate

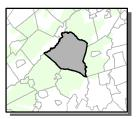
High

Preservation Area

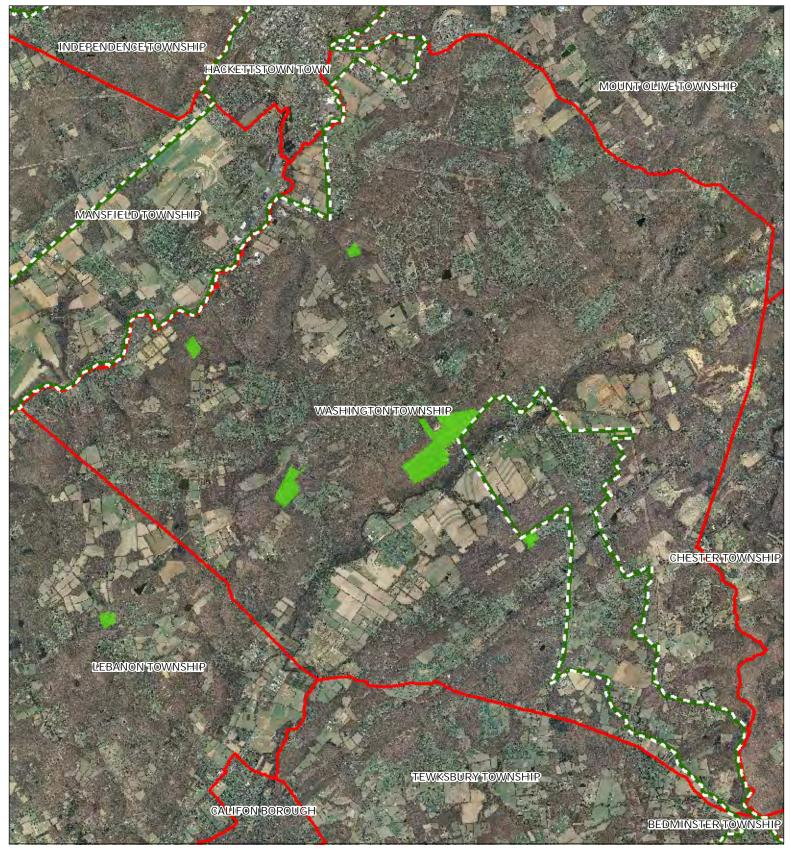
Municipal Boundaries

WASHINGTON TOWNSHIP Figure AA








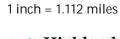


Special Envrionmental Zones
Preservation Area
Municipal Boundaries

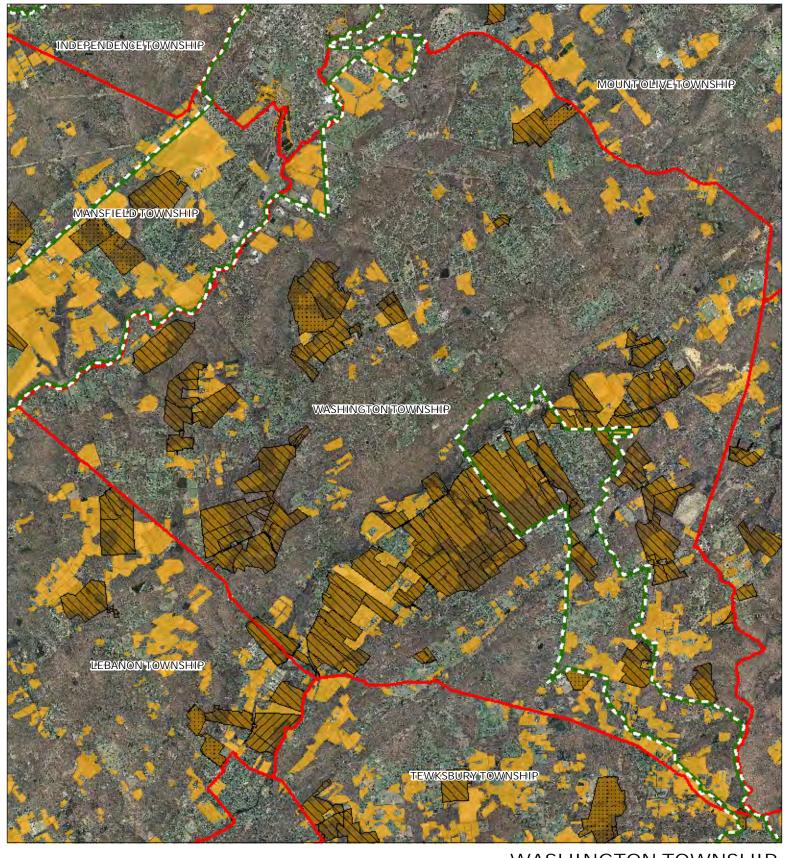
WASHINGTON TOWNSHIP Figure BB

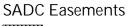


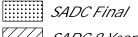












SADC 8 Year

SADC Preserved


Preserved Farmland Agriculture Uses

Preservation Area Municipal Boundaries

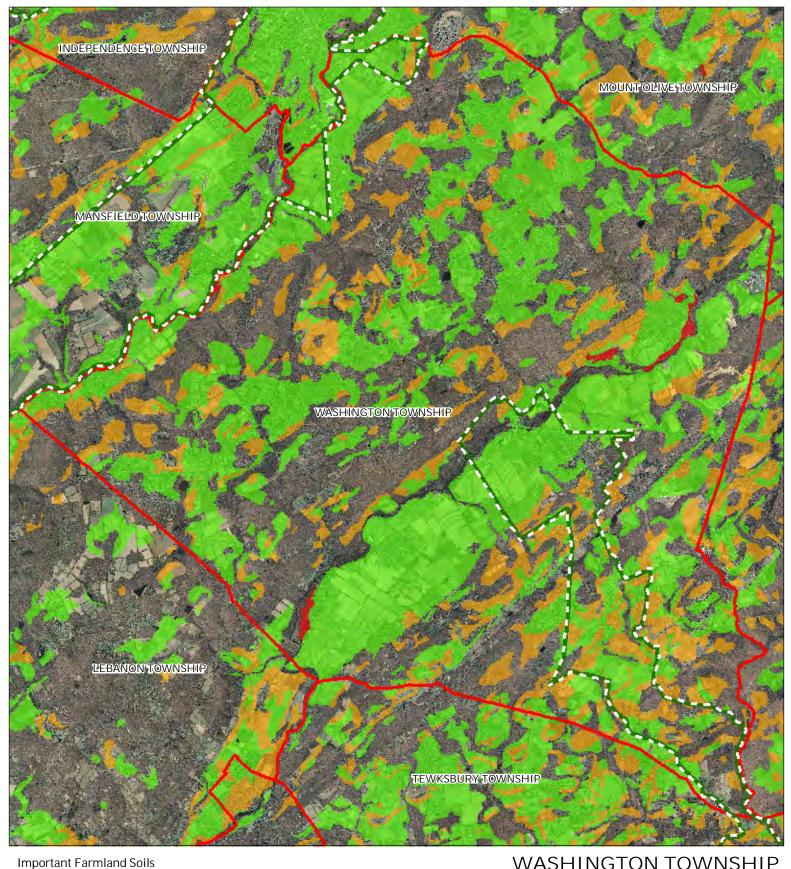
WASHINGTON TOWNSHIP

Figure CC









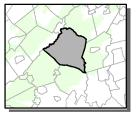


Preservation Area

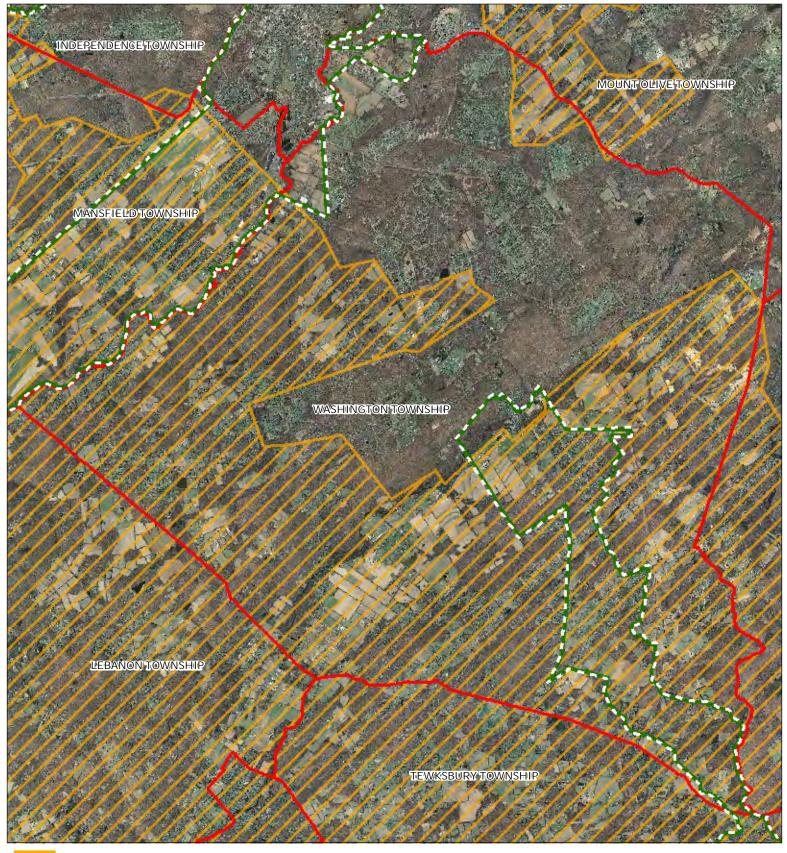
Municipal Boundaries

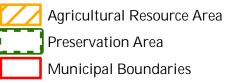
WASHINGTON TOWNSHIP Figure DD





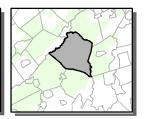




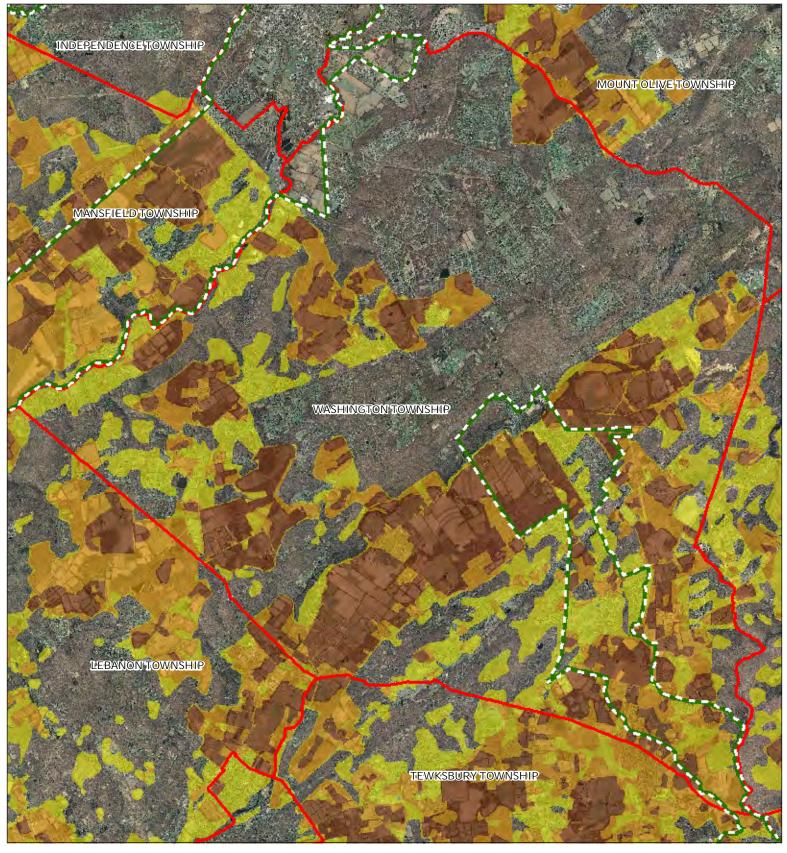


WASHINGTON TOWNSHIP Figure EE

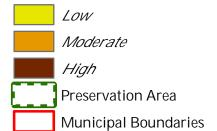






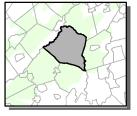


Agricultural Priority Area

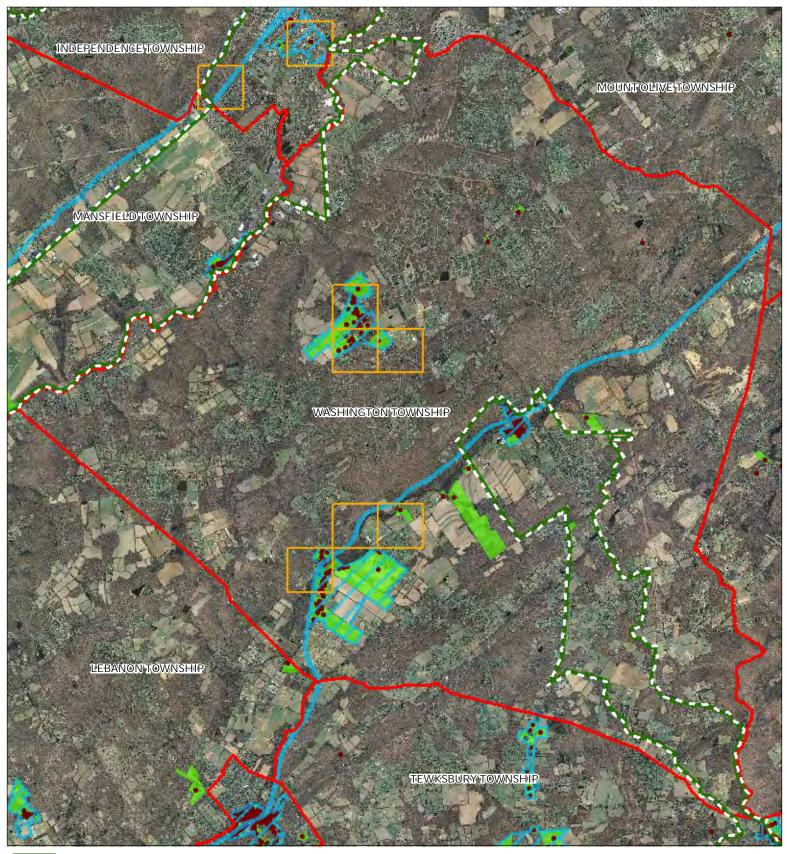


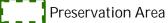
WASHINGTON TOWNSHIP Figure FF











Municipal Boundaries

Archaeological Grids (1 sqmi)

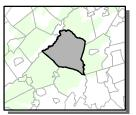
NJ Historic Districts

• Historic Property Points

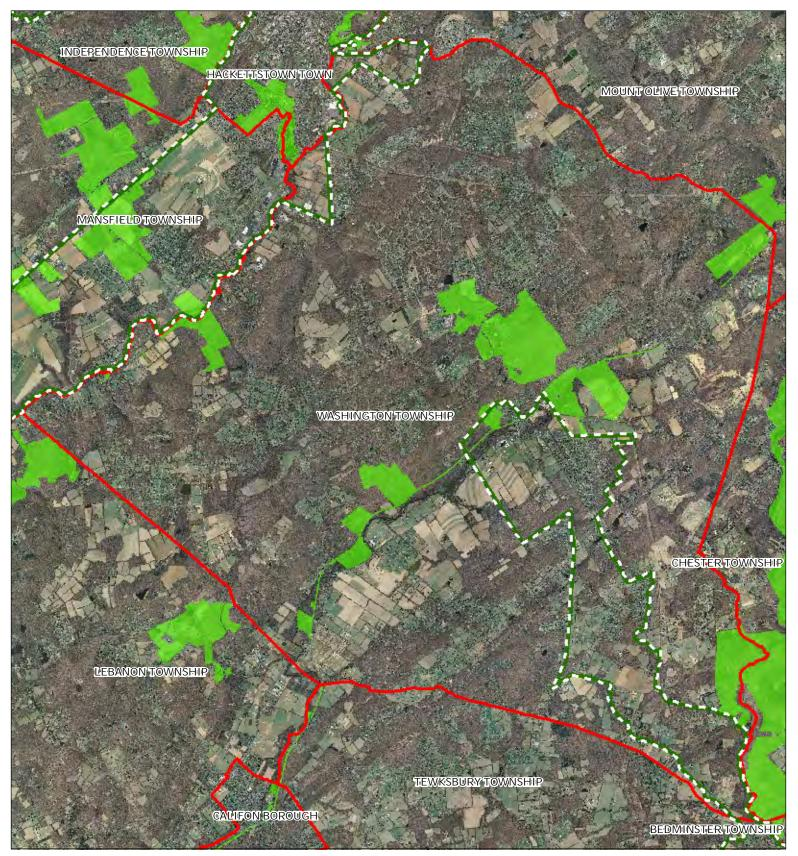
Historic Property Polygons

WASHINGTON TOWNSHIP Figure GG













WASHINGTON TOWNSHIP

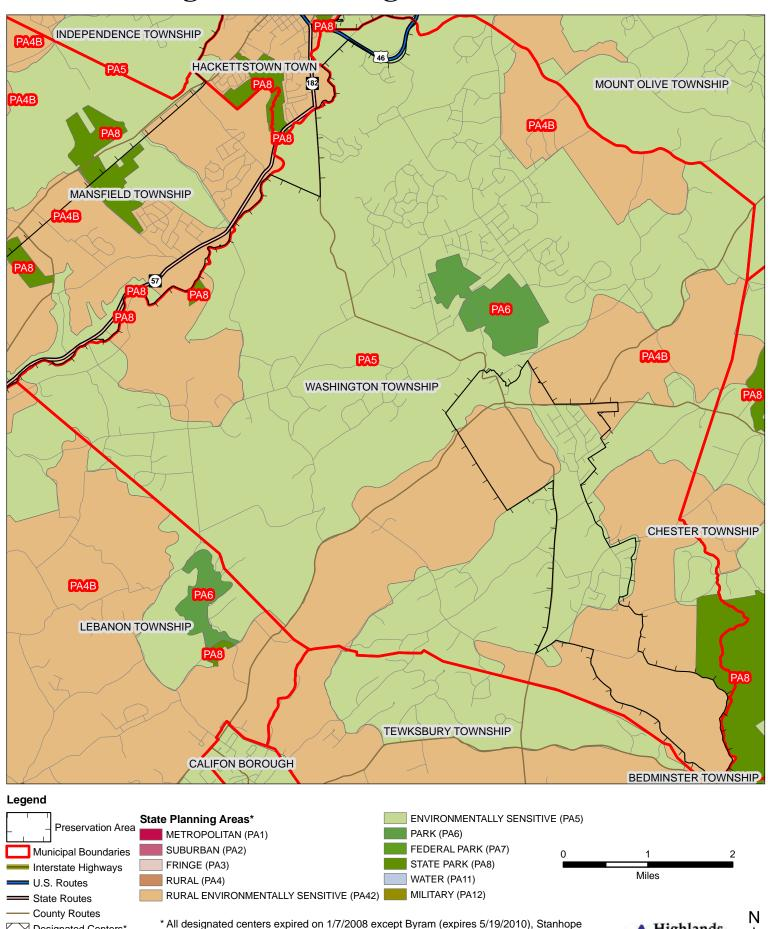
Figure HH











(expires 10/16/2008), and Sparta and Vernon (expire 7/16/2009). Center designation may be redesignated by the State Planning Commission and the Highlands Council. State

Planning Areas are from the State Development and Redevelopment Plan.

Designated Centers*

